Resources Conservation Practices

Conservation Buffers & Water Quality



Conservation Quiz

1. Where should conservation buffers be placed?

2. How wide should a conservation buffer strip be for sediment control and nutrient removal?

3. How do conservation buffer strips help improve water quality? (Answers located on page 3.)

IOWA STATE UNIVERSITY Extension and Outreach onservation buffers are areas or strips of permanent vegetation established in and around row crops. They include filter strips, riparian buffers, field borders, shallow water areas for wildlife, grassed waterways, field windbreaks, shelterbelts, designated wellhead protection areas, living snow fences, and contour grass strips. Buffers are designed to intercept sediment and nutrients and reduce soil erosion; however, they also help enhance air and water quality and fish and wildlife habitats, which encourages biodiversity and beautifies agricultural landscapes.



Conservation Buffers & Water Quality

Understanding Conservation Buffers

Each type of conservation buffer uses different vegetative species, ranging from grasses to shrubs to trees. These living filters, which work together to improve water quality, replace the natural system that once protected most surface water bodies. As runoff flows over the land, grasses slow it down, allowing soil particles to settle into the buffer zone rather than being transported to surface water. The root systems of some grasses may grow more than six feet deep, providing deep pores and increasing water infiltration. Increased water infiltration also reduces the severity of flooding and increases the rate of groundwater recharge. The woody stems of shrubs and trees obstruct surface runoff that flows into streams and help slow floodwaters. Trees near streams' edges offer similar soil and stream-bank protection.

Effects of Conservation Buffers on Water Quality

Conservation buffers are among the best management practices that producers can use to protect water quality. They are flexible in size, can be strategically located in and around fields to reduce surface runoff and soil erosion, and can be used in conjunction with other best management practices to protect and improve water quality.

Buffers serve a critical role in reducing sediment, nutrients, and agricultural chemicals that are transported to surface water bodies (Table 1). The permanent vegetation in buffers acts as a settling basin for sediment in water runoff and uses the nutrients in the sediments. Buffers can reduce sediment, nutrients, and agricultural chemicals in water runoff by 50 percent to 100 percent. In addition to intercepting pollutants, they also prevent banks from falling into water bodies, reduce wind damage to young plants, increase farm profitability by taking marginal land out of production, and increase or improve wildlife and fish habitats.

Managing Conservation Buffers

Buffers are more easily maintained when additional upland conservation practices are used to limit the rate of sediment reaching the buffers. They must be maintained regularly to work efficiently and remain healthy and competitive. Regular maintenance includes carefully controlling grazing and field traffic, harvesting buffers, and removing deposited sediment. Healthy, actively growing vegetation is capable of taking up and degrading trapped nutrients and agricultural chemicals.

Placing conservation buffers *Conservation buffers are useful in and around agricultural row-crop fields, along streams, and around lakes and wetlands. They are most effective when combined with other best management practices to prevent the buffer system from being overloaded with sediment.*

Maintaining conservation buffers

- Removing deposited sediment
 Sediment trapped by buffers

 changes the land shape and may
 cause runoff to flow parallel to
 buffers rather than across them.

 Sediment must be removed

 from these areas and vegetation
 reestablished when necessary.
 It is critical to minimize the
 load of sediment in the runoff
 flowing across buffers by using
 conservation tillage systems in
 fields above conservation buffers.
- Mowing conservation buffers Buffers may require mowing for weed control or other reasons. Mowing also encourages some grass species to tiller and produce denser vegetation at the soil surface; however, short cutting stiff-stemmed grass species may reduce the flow retardence of vegetation. Mowing buffers stimulates vegetation growth, which actively absorbs nutrients and degrades pesticides as well as supplies carbon for microbial degradation.
- Harvesting conservation buffers
 Periodically harvesting buffer
 vegetation removes trapped
 nutrients from the system, which
 prevents their eventual release to
 the soil and potential movement
 to water.
- Reduced traffic patterns and use Driving heavy equipment on buffers leads to soil compaction and reduced water infiltration. It also can cause ruts when the soil is wet, which may encourage concentrated flow to bypass the filtering ability of the buffer. In addition, grazing livestock on buffers may reduce grass height and contribute to soil compaction. Planning a grazing system that allows quick, intensive foraging under good soil conditions is essential. Removing livestock when the soil is wet reduces potential damage to buffers.

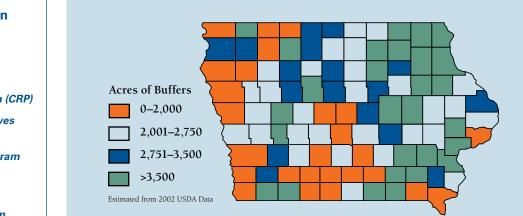
Table 1. Infiltration and captured sediment, atrazine, metolachlor, and cyanazine in buffer strips from six natural rainfall events.

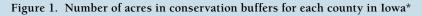
Rain Event	Infiltration	Sediment	Atrazine	Metolachlor	Cyanazine
(E)	(%)	(% Retained)	(% Retained)	(% Retained)	(% Retained)
El	9	44	13	22	15
E2	34	57	44	33	37
E3	97	100	100	100	100
E4	44	65	54	51	49
E5	98	98	98	99	98
E6	69	86	58	73	69

Source: Arora, K., S.K. Mickelson, J.L. Baker, D.P. Tierney, and C.J. Peters. 1996. Herbicide retention by



The riparian buffer along the stream is part of a nationally designated demonstration area for riparian buffers in Story County.





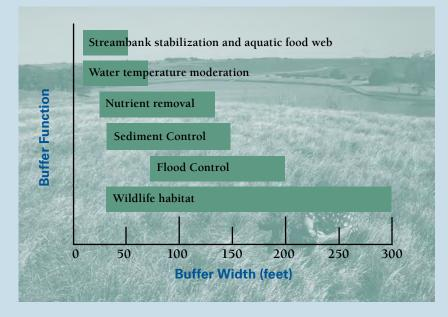


Figure 2. Recommended conservation buffer strip width for different functions or uses.

vegetative bufferstrips from runoff under natural rainfall. ASAE Transactions 39(6):2155-2162

Programs/agencies that can help with cost sharing and planning for conservation buffers

1. Conservation Reserve Program (CRP)

2. Environmental Quality Incentives Program (EQIP)

3. Wildlife Habitat Incentive Program (WHIP)

4. Wetlands Reserve Program

5. Stewardship Incentive Program

6. Natural Resources Conservation Service (NRCS)

7. Farm Service Agency (FSA)

8. Department of Natural Resources (DNR)

9. Iowa State University (ISU)

Ouiz Answers: 1. Conservation buffer strips should be placed between surface water and agricultural fields. 2. Conservation buffers used for sediment control and nutrient removal range in width from 40 feet to 150 feet. 3. Buffer strips improve water quality by intercepting sediment, nutrients, and agricultural chemicals before they pollute surface water.

All photographs are from the NRCS Web site photo gallery (www.nrcs.usda.gov).

*Chart adapted and modified from <u>www.ctic.purdue.</u> edu/ctic/BuffersProject/IA/County/BUF_AC_IA.gif.

Conservation Buffers & Water Quality

Resources Conservation Practices:

Soil Erosion and Water Quality is published by Iowa State University Extension, with funding support from the USDA Natural Resources Conservation Service through Cooperative Agreement No. 74-6114-0-2.

Reviewed by Mahdi M. Al-Kaisi. Prepared by Mahdi M. Al-Kaisi, Associate Professor, Department of Agronomy; Mark Hanna, Extension Agricultural Engineer, Department of Agricultural and Biosystems Engineering; and Mark Licht, Extension Program Specialist, Department of Agronomy. Edited by Tracy S. Petersen. Design by Jill Koch, CedarLeaf Design.

Visit the ISU Department of Agronomy Web site at <u>www.agron.iastate.edu</u> and the ISU Department of Agricultural and Biosystems Engineering Web site at <u>www.abe.iastate.</u> edu. This institution is an equal opportunity provider. For the full non-discrimination statement or accommodation inquiries, go to www.extension.iastate.edu/diversity/ext.

File: Agronomy 8-1

PM 1901f Reviewed September 2009

